

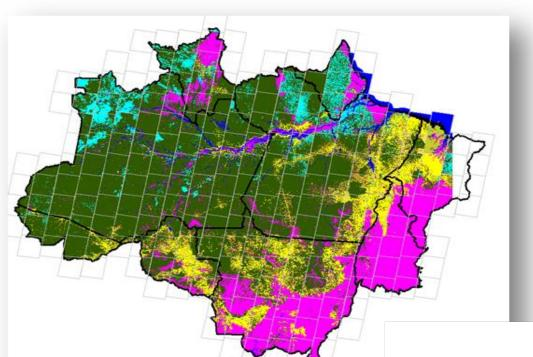
De Monitoramento do Desmatamento na Amazônia para um Sistema de Monitoramento para REDD+

Dalton M. Valeriano

5ª reunião GTT REDD+ 21-22 de março, 2016



PRODES - INPE's Amazon Deforestation Monitoring



Monitoring program started in 1988

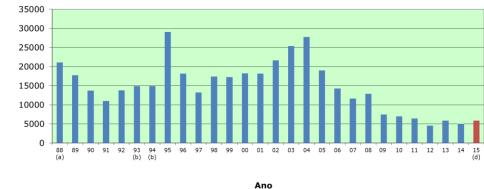
Oriented to deforested area calculation

Object: Clear cut with MMA of 6.25 ha

Based on yearly wall to wall maps from classification of TM/Landsat, CBERS/CCD, ResourceSat/LISS-3, DMC, SPOT/HRC

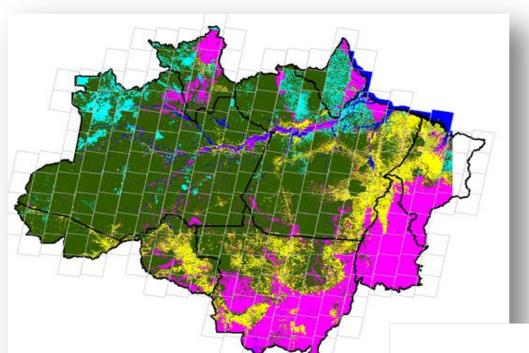
Restricited to forested areas in Brazilian Legal Amazon Region

Taxa de Desmatamento Anual na Amazônia Legal





PRODES - INPE's Amazon Deforestation Monitoring



Monitoring program started in 1988

Oriented to deforested area calculation

Object: Clear cut with MMA of 6.25 ha

Based on yearly wall to wall maps from classification of TM/Landsat, CBERS/CCD, ResourceSat/LISS-3, DMC, SPOT/HRC

Restricited to forested areas in Brazilian Legal Amazon Region

Originally conceived as a metric to evaluate effectiveness of deforestaton control policies

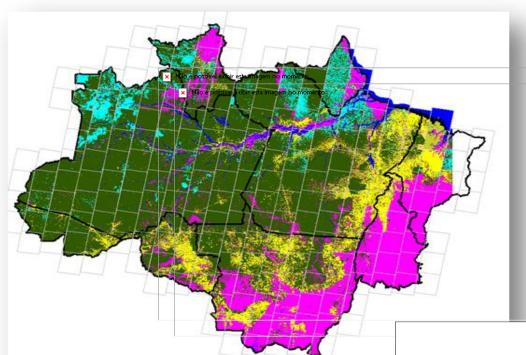
In 2003 deforestation maps were made available in internet

Then applied to deforestation control, GHG reporting, academic studies, public awareness





From deforestation control to REDD+



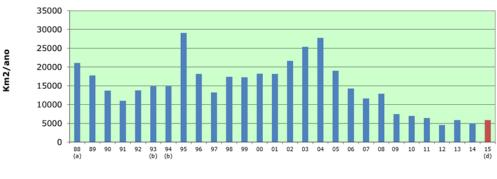
2004 – Brazil launches the Government Plan to to Prevent and Control Deforestation in the Amazon – PPCDAm

Deforestation level drops significantly

2008 - PRODES transparency and PPCDAm sound results become basis for the agreement between Brazil and Norway on payment for voluntary deforestation reduction, a bilateral REDD+ test case. BNDES/Amazon Fund

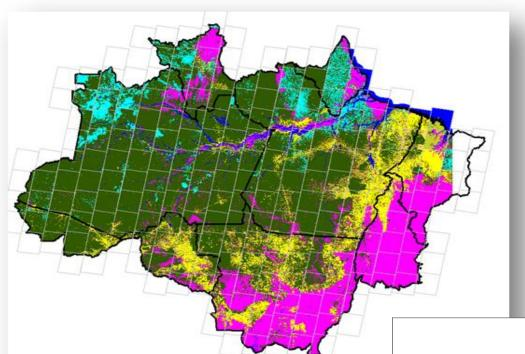
Taxa de Desmatamento Anual na Amazônia Legal

Ano





From deforestation control to REDD+



2004 – Brazil launches the Government Plan to to Prevent and Control Deforestation in the Amazon – PPCDAm

Deforestation level drops significantly

2008 - PRODES transparency and PPCDAm sound results become basis for the agreement between Brazil and Norway on payment for voluntary deforestation reduction, a bilateral REDD+ test case

2014 - PRODES data is used in Brazilian Submission of Forest Reference Emission Level, FREL, a first step to install REDD+ mechanisms for the country.

Regional and partial submission





INPE's State of the Forest Monitoring Programs:

- Forest Degradation (DEGRAD)
- Forest Logging (DETEX)

REDD+ Working Group

National definition of Forest Degradation for REDD+ policies.

Ministerial Ordinance for LCLUFC Monitoring System

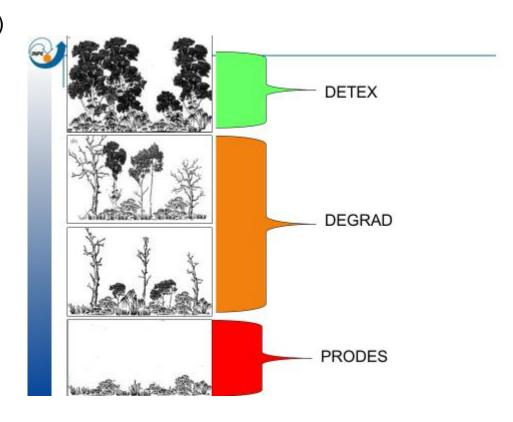
Action Plan toward the National Monitoring System



INPE's State of the Forest Monitoring Programs:

- Forest Degradation (DEGRAD)
- Forest Logging (DETEX)

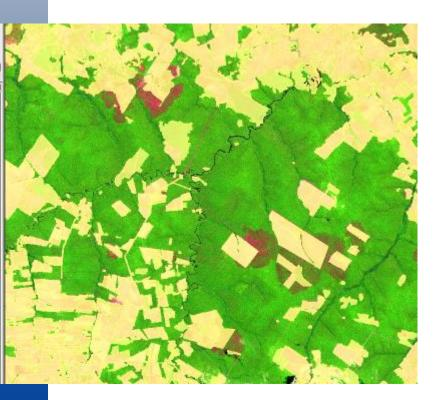


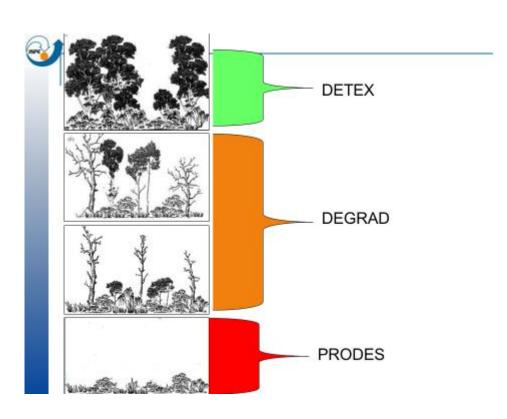




INPE's State of the Amazon Forest Monitoring Programs:

- Forest Degradation (DEGRAD)
- Forest Logging (DETEX)




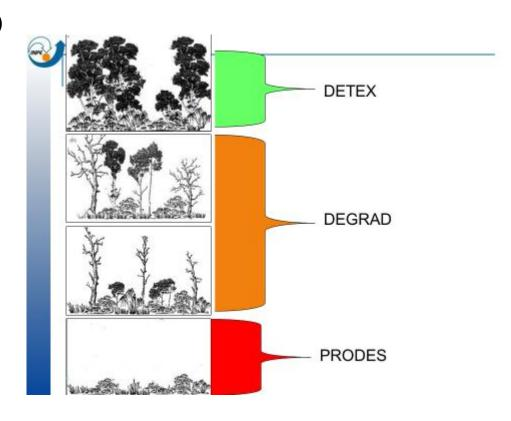




INPE's State of the Amazon Forest Monitoring Programs:

- Forest Degradation (DEGRAD)
- Forest Logging (DETEX)

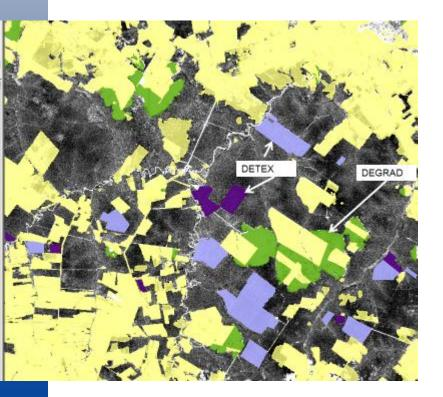


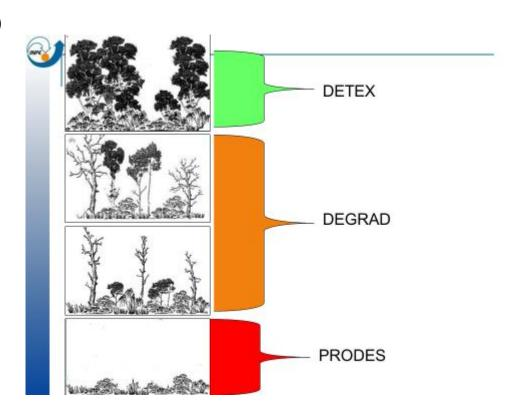




INPE's State of the Amazon Forest Monitoring Programs:

- Forest Degradation (DEGRAD)
- Forest Logging (DETEX)







Present monitoring approach

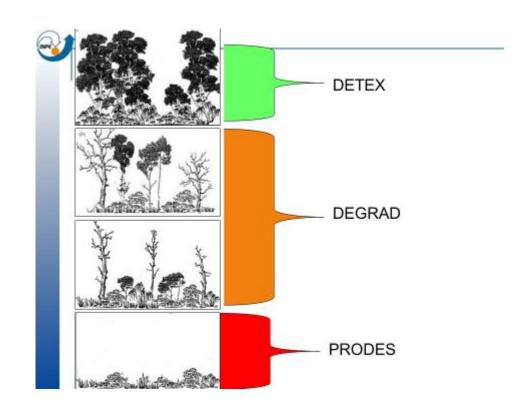
Multiscale continuous monitoring:

DETER-A (250-350 m) Activity alert

DETER-B (60m)

DETER-C (30 m)

Deforestation (3 classes) Logging (2 classes) Fire scar





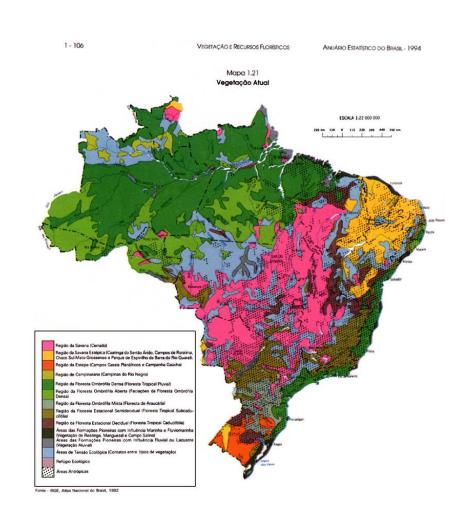
REDD+ Working Group (Ministry of Environment)

- National definition of Forest Degradation for REDD+ policies:
- Stil under work. Converging points are:
 - Forest fire is a degradadation event except when prescribed
 - Logging activity is a degradation event when ilegal at any instance
 - Firewood gathering not being considered yet



Ministerial Ordinance for LCLUFC Monitoring System (nov 2015)

- Sets the Action Plan toward the National Monitoring System
- Priorities Amazon, Cerrado, Atlantic Forest, Caatinga, Pantanal, Pampa
- Themes Deforestation, Forest Degradation, Forest Regeneration, Land Use
- Timeline 2016 -2020.
- Fundings Government, BR-NO Amazon Fund, WB/CF/FIP, WB/GEF, DE-GIZ,
- UK-DEFRA





Needs for REDD+ policies

Issue of Forest Reference Emission Level (FREL)

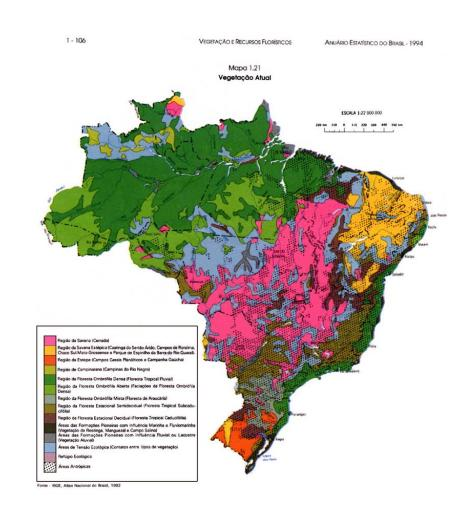
Deforestation 2000-2010
Base map (2000) under review (next)
Expect date for all set November 2016

Degradation 2000-2010 (Setzer)

Regeneration 2000-2010 (?)

Implementation of a monitoring system for national MRV communications

Same concept of DETER Family for the Cerrado will be adopted





Present (Urgent) Challenges:

Definition of deforestation Clear cut or conversion?

Definition of forest degradation

Definition of forest cover in open vegetation domains

